Mangrove Conservation and Restoration Enhancing Synergies with Climate Change Mitigation & Adaptation, Disaster Risk and Poverty Reduction for Coastal Communities

> Sakaguchi Noriaki Ph.D. Global Environment Department Japan International Cooperation Agency

15 November 2024 Japan Pavilion, Blue Zone COP29, UNFCCC, Baku, Azerbaijan

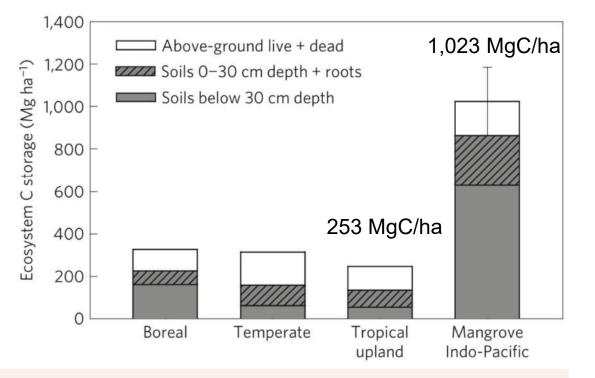


Multiple Benefits from Mangrove Ecosystem

Contribution of Mangrove Ecosystem to Climate Change Control Mitigation

Mangrove ecosystems store much higher carbon

Mangrove ecosystem stores much higher carbon in below-ground than terrestrial forests. 85-90% of total carbon is stored belowground (Donate et al. 2011).



Organic matters from river and sea, are trapped by roots and deposited on the ground. then stored below-ground for longer period under anaerobiotic condition.

Adaptation

Sediment trap & accretion function of mangroves protect coastal lines from SLR and abrasion

Soil Accretion Rate by Mangrove Ecosystem

Habitat Type	Accretion rate (mm/year)	
Fringe	1.6 – 8.6	
Riverine	6.5 - 13.0	
Interior	0.7 - 20.8	
Overwash island	4.4 - 6.3	
	(1/	

(Krauss *et a*l 2014)

>Average accretion rates in mangrove are higher than SLR rate (3.2mm/year) between 1993 and 2010.

Enable to address SLR rates projected by IPCC 1.5°C rise: 3.33 – 6.39mm/year (SSP1-1.9 scenario) 2.0°C rise: 3,72 – 7.21mm/year (SSP1-2.6 scenario)

Contribute to Climate Change Adaptation in Coastal Areas and SIDS

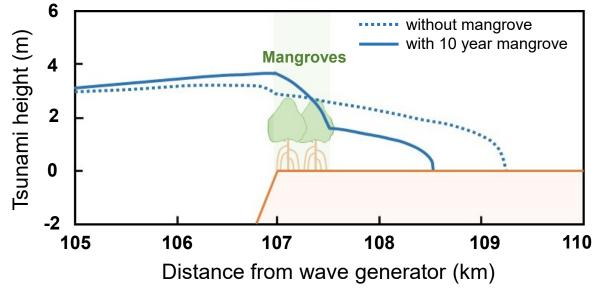
Contribution of Mangrove ecosystem to DRR and Livelihood

Tsunami reduction by mangrove

- Tsunami reduction effect was analyzed by field survey and modeling on the <u>2004 Indian Ocean</u> <u>tsunami</u> in Banda Aceh (Yanagisawa, *et al.* 2009).
- Tsunami height is effectively reduced by mangroves, compared without mangroves.

Tsunami height reduction by mangroves

This figure is modified from original one by Yanagisawa et al. (2009).



Conditions for numerical modelling

Tsunami : Wave Period: 40 min. Height: 3m Coastal landform : Simplified from the nearshore of Banda Aceh Mangrove forest : 500m width and composed of 10 year-old *Rhizophora* Livelihood enhancement

Fisheries





Economic value of Fisheries and Tourism

Based on reviews on relevant literatures in the world, economic value of fisheries and tourism of mangrove forests are estimated. (Salem & Mercer, 2012)

	Mean (USD/ha/year)	Min - Max	Sites
Fisheries	23,613	10 - 555,168	51
Tourism	37,927	1.74 - 507,368	14

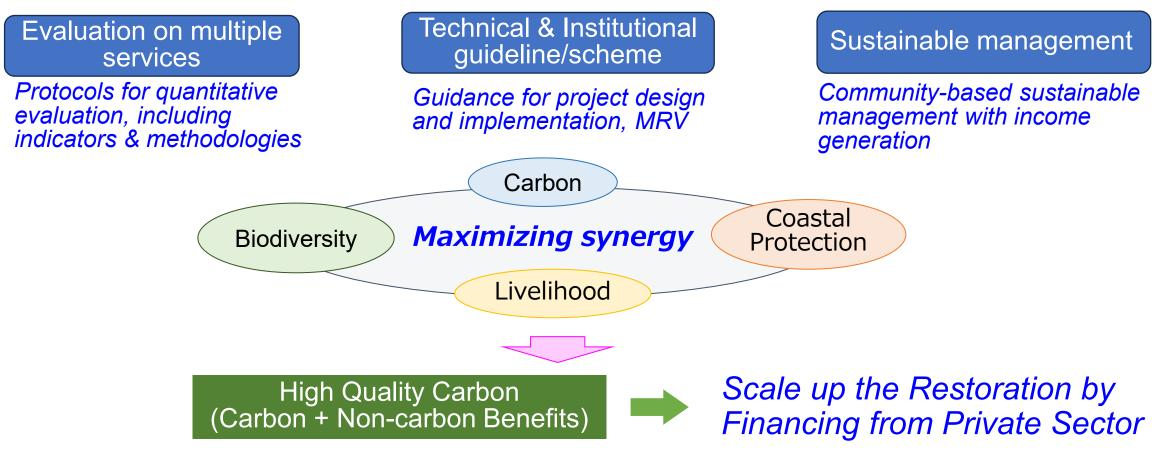
How do we maximize the multiple benefits in mangrove restoration?

Challenges on the Restoration

- > Trade-off on Carbon versus Biodiversity, other services
- Sustainable management by local communities with livelihood

Key points for ensuring multiple benefits in the restoration

Results from Mangrove Side Event at the COP16, CBD at Cali Colombia



JICA's Cooperation and Approach on Mangrove Conservation with Addressing Social Challenges

JICA's Cooperation for Mangrove Conservation

JICA Projects on Mangroves in the World

JICA has been conducting cooperation projects with Philippines, Indonesia, Vietnam, Myanmar, Palau, Oman, Mauritius, Brazil and Mexico.



Supporting to enhance capacities and develop models for mangrove rehabilitation and sustainable management through technical cooperation.

Cooperation with Indonesia

MoEF Indonesia and JICA have been working together for a long period through the following technical cooperation projects:

- 1992-99: The Development of Sustainable Mangrove Management Project --- Development of rehabilitation technique and sustainable management
- 2001-06: Mangrove Information Center Project: Development of MIC and its function
- 2007-10: Sub-Sectoral Program on Mangrove -- Extension of sustainable management to site levis
- 2011-14: Mangrove Ecosystem Conservation and Sustainable use in the ASEAN Region (MECS) Project
- 2022-23 Renovation of MIC Exhibition and Training Rooms
- 2025-28 Project on Strengthening Capacity of Sustainable Management of Mangrove for Ecosystem-based Adaptation to Climate Change

Mangrove Information Center



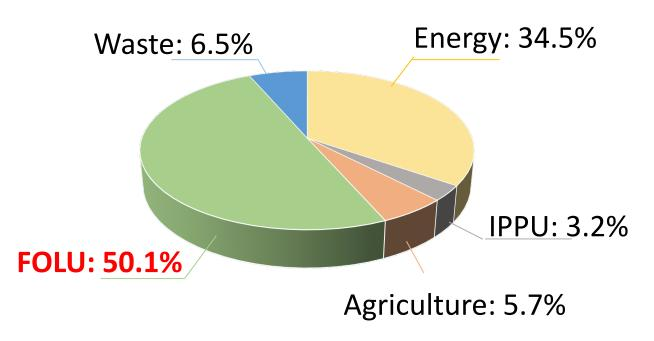




Contribution to Policies on Climate Change Mitigation in Indonesia

50.1% of GHG Emission comes from FOLU

- Total GHG emissions in 2019 was 1,845 x10⁶ tonCO2e
- Main contributing sector was Forestry and Other Land Uses (FOLU) 50.13%.

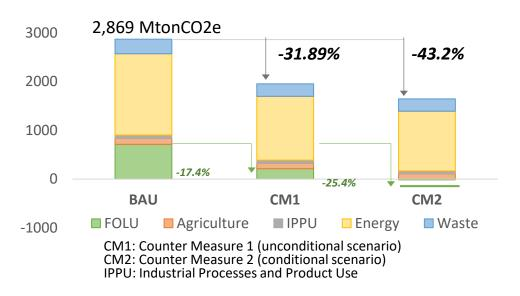


Emission Reduction in Enhanced NDC 2022

- Reduce 31.9% of emission (unconditional) and up to 43.2% (conditional) against the 2030 BAU scenario (2,869 x10⁶tonCO2e).
- FOLU Contribution to the Reduction
 <u>17.4%</u> out of 31.9% target(unconditional)

 <u>25.4%</u> out of 43.2% target (conditional)
- by halting deforestation, sustainable management, peatland restoration and fire prevention.

NDC targets on emission reduction by 2030



Contributing to Policies on Mangrove Restoration and Sustainable Management

600,000ha Mangrove Restoration

GOI commits accelerating to restore mangrove forests targeting 600,000ha by 2024 by Presidential Decree (No.120, 2020).

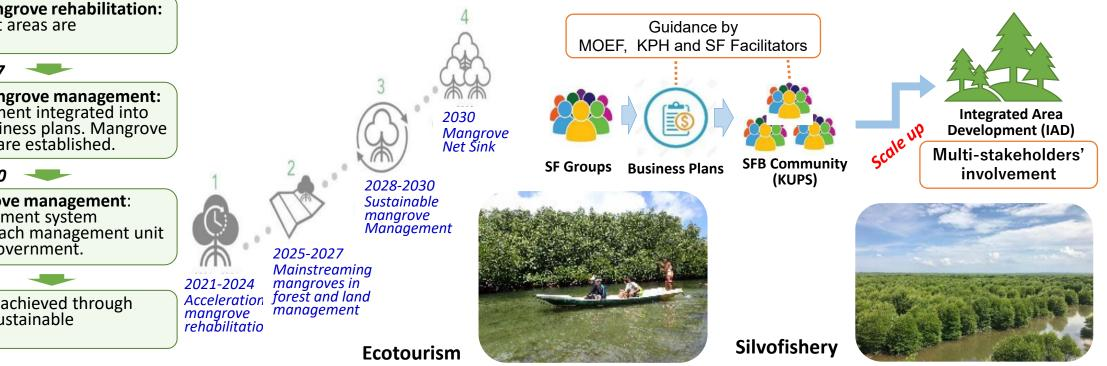
Roadmap for Mangrove Rehabilitation 2021–2030

Phase 1: 2021 – 2024

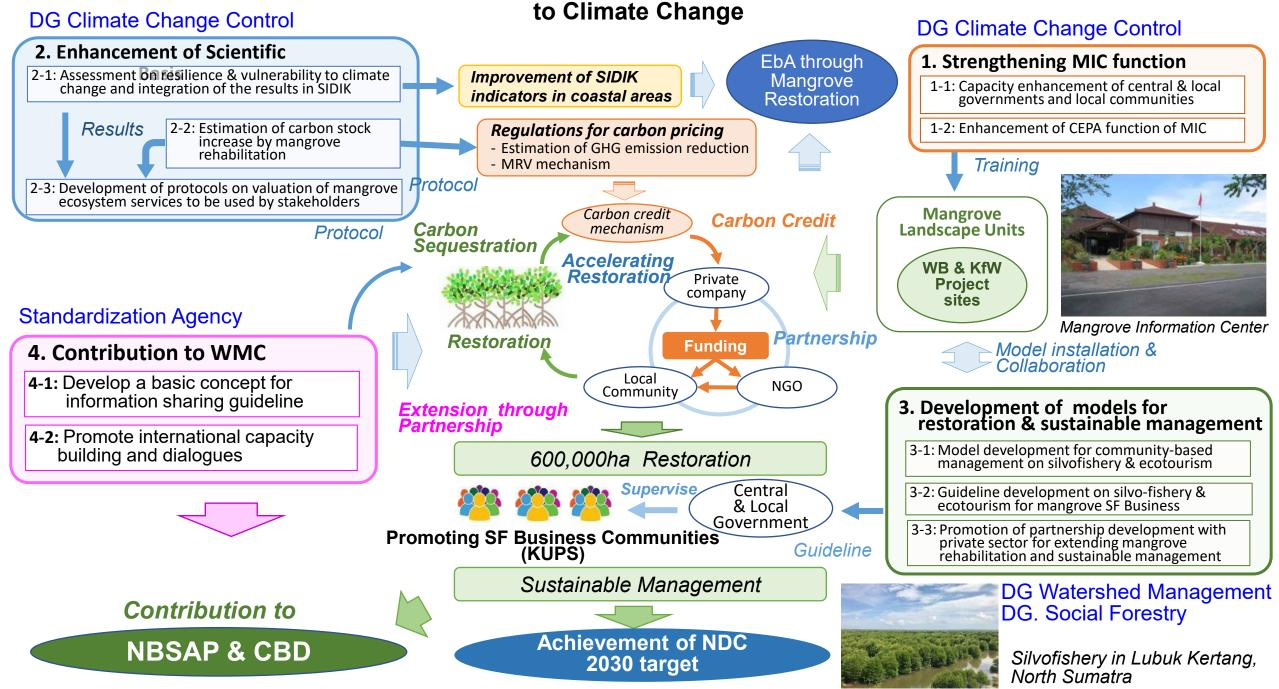


Social Forestry Business Development

- SFB is sustainable forest management system,
- Communities manage forests sustainably to improve livelihood, ensuring environmental and socio-cultural balance.
- > SFB Groups develop Social Forestry Management Plan (RKPS), and establish SFB Community (KUPS) according to commodities, such as silvofishery and ecotourism.



Project on Strengthening Capacity of Sustainable Management of Mangrove for Ecosystem-based Adaptation



Thank you for your kind attention!!