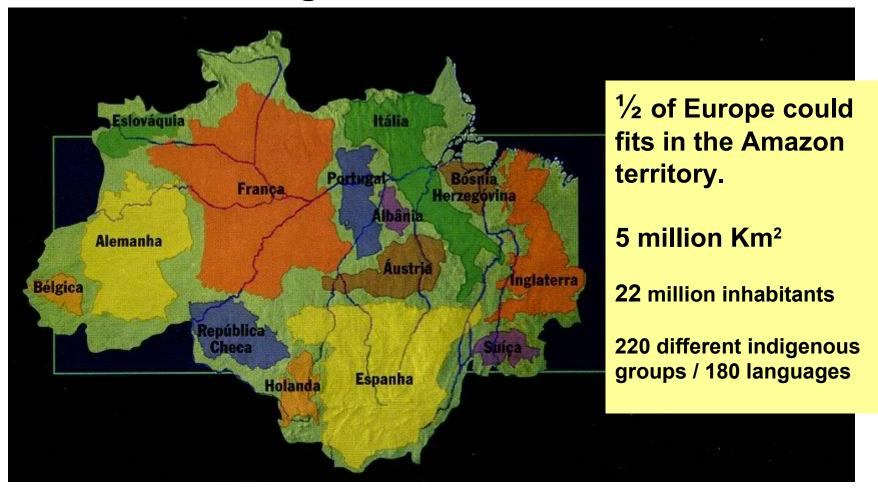
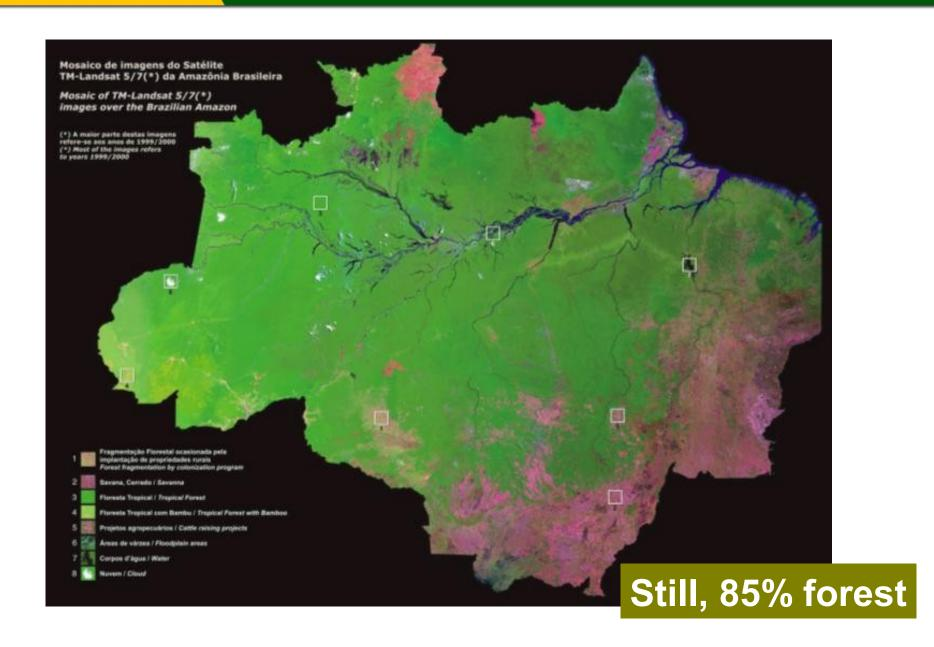




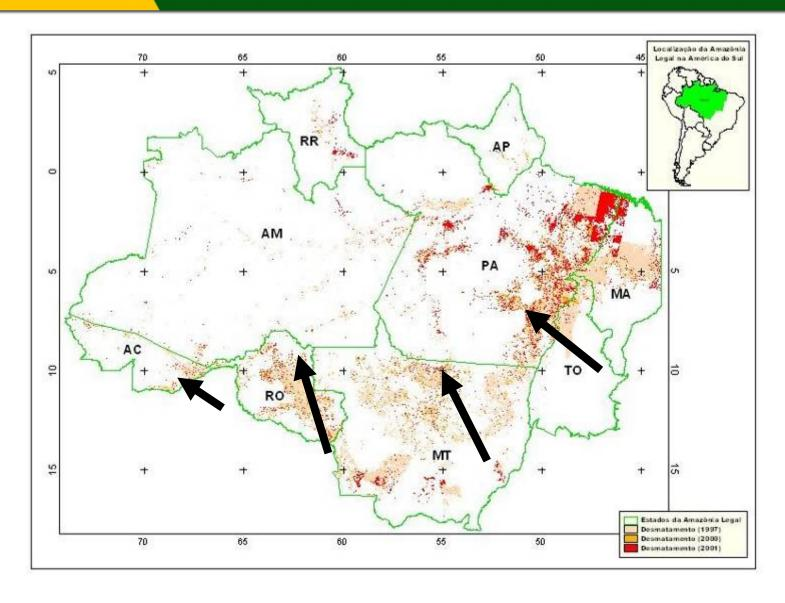
The Amazon Region





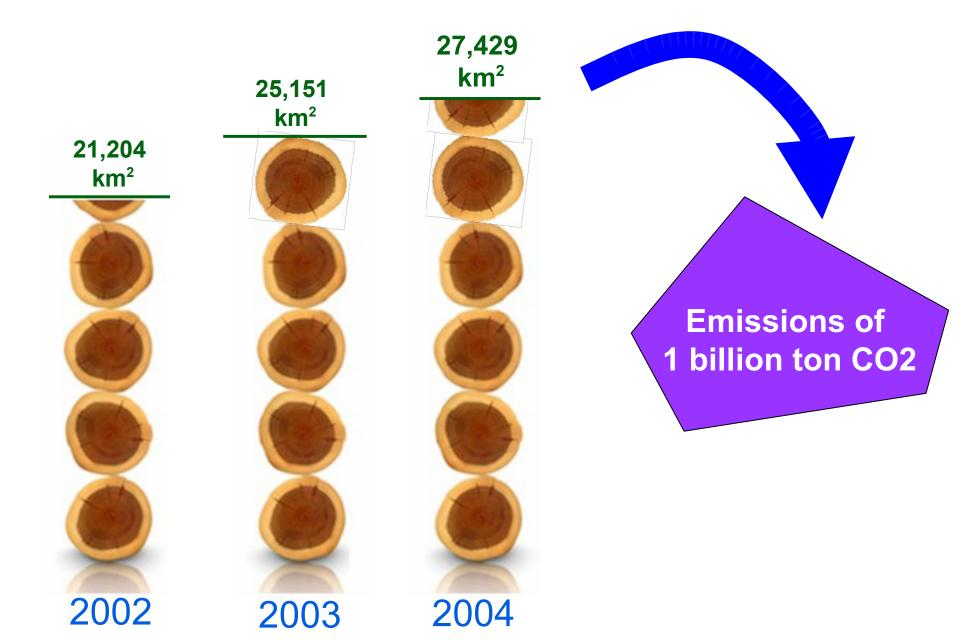


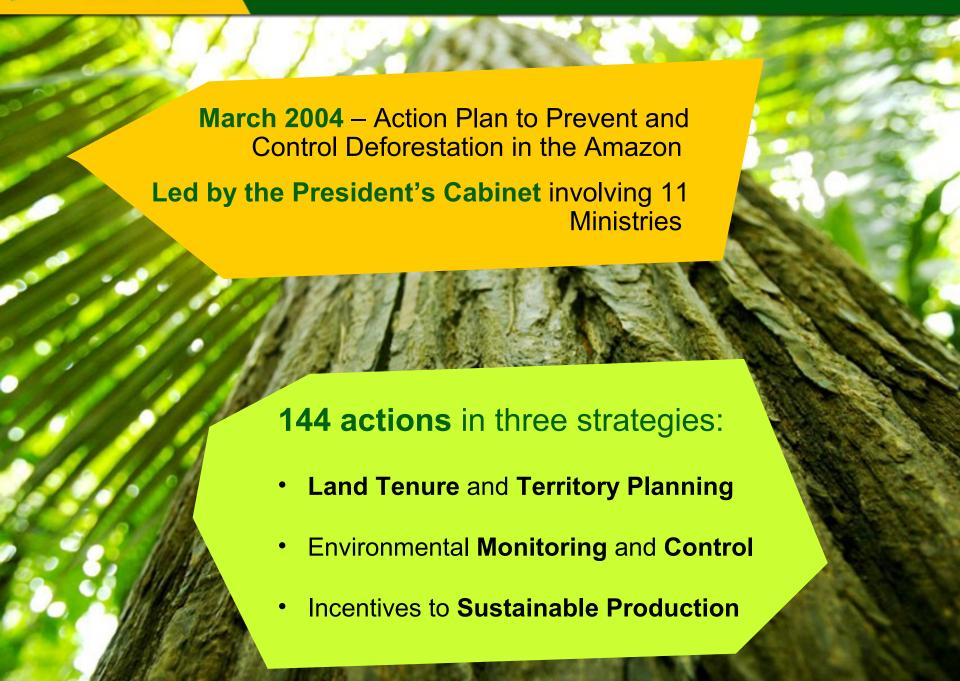




But, we lost 15% in 30 years









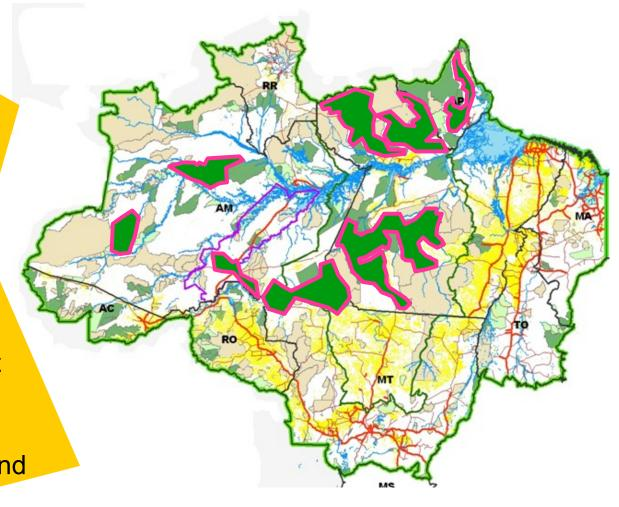
OUTPUTS \rightarrow Land Tenure and **Territory Planning**

10 million ha of Indigenous Territories created

20 million ha of Protected Areas

3,9 million ha of Sustainable Settlement Projects

66 thousand ileggal land titles canceled





OUTPUTS \rightarrow Environmental Monitoring and Control

1 million m³ of illegal logs apprehended

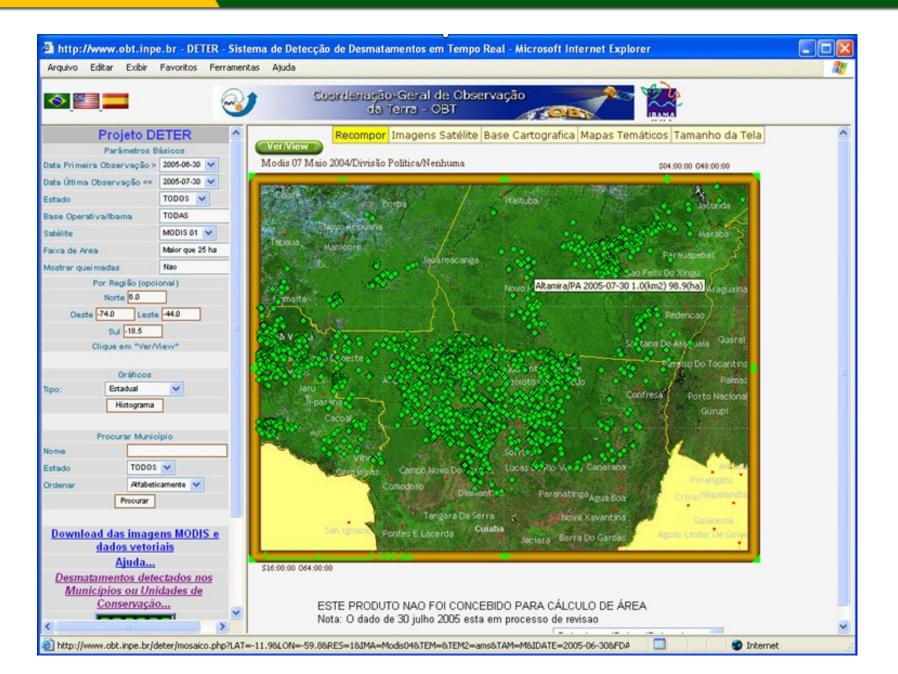
Over 500 people in prison including over 110 corrupt public servants

Real time remote survery system to monitor deforestation and logging





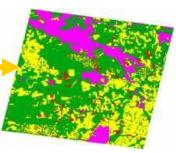
Action Plan for Deforestation Prevention and Control in the Amazon



Monitoring System



PRODES Project



Deforestation previous years



Most current MODIS image



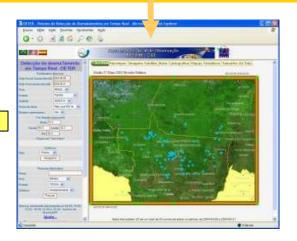
Reception station Cuiabá/MT

INPE Processing: detection of new deforested areas

Dissemination on the Internet



Surveillance: situation room in IBAMA and other institutions

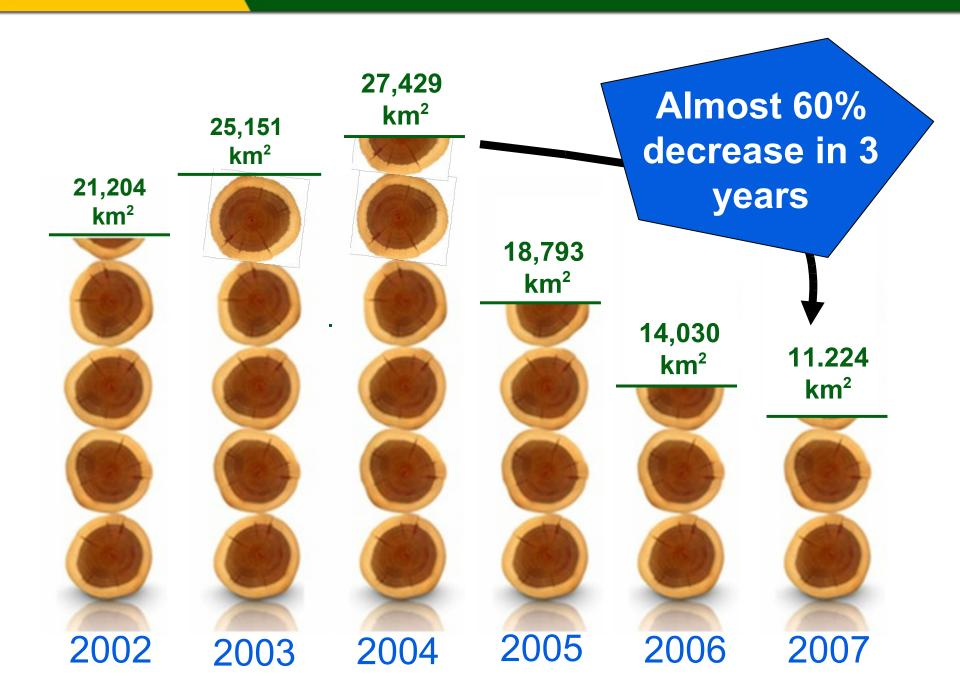




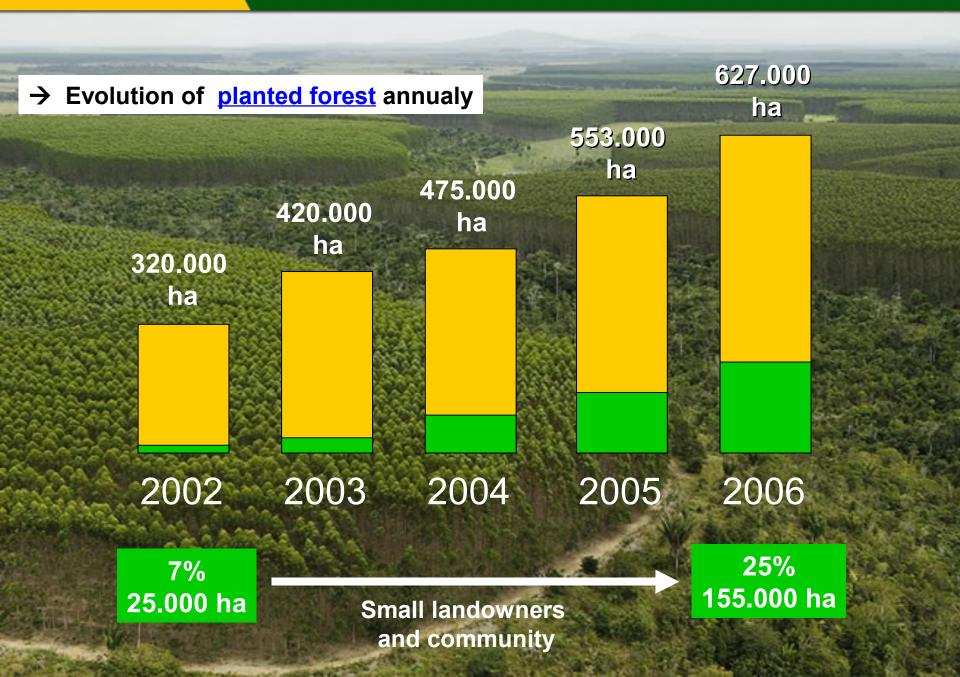
OUTPUTS -> Incentives to Sustainable Production

- **New legislation** and regulation for management of **Public Forests**
- 19 million hectares of Sustainable Forest Districts
- 193 million hectares in the Public Forest Nacional Registery
 - **4 million hectares** of extrativist reserves
 - Increase on FSC certified forests from 300.000 to 3 million hectares

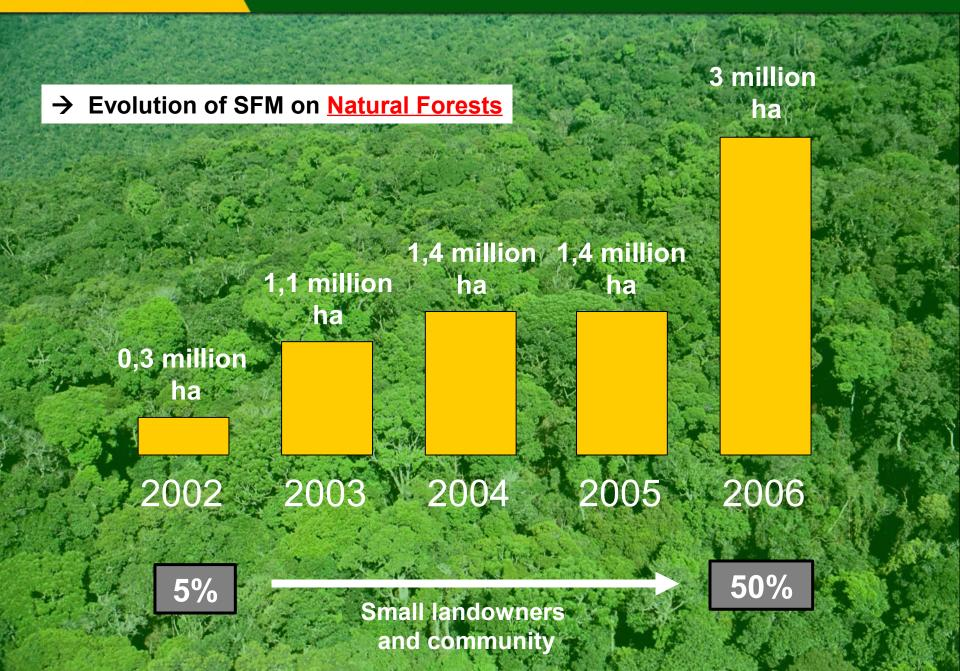
















Goal → promote the continuous and consistent decrease of deforestation rate in Brazil

Main Challenge:

Make forest more valuable than the alternative use of land

The incentives for RED can be a excellent opportunity mobilize resources to face this challenge