
# The Greater Gola Landscape

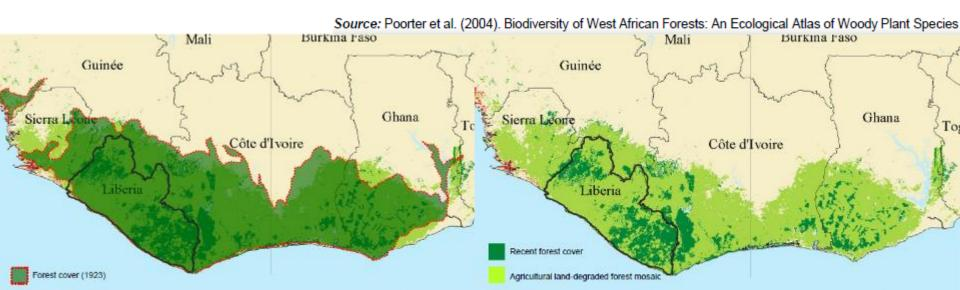
Transboundary conservation in Sierra Leone + Liberia





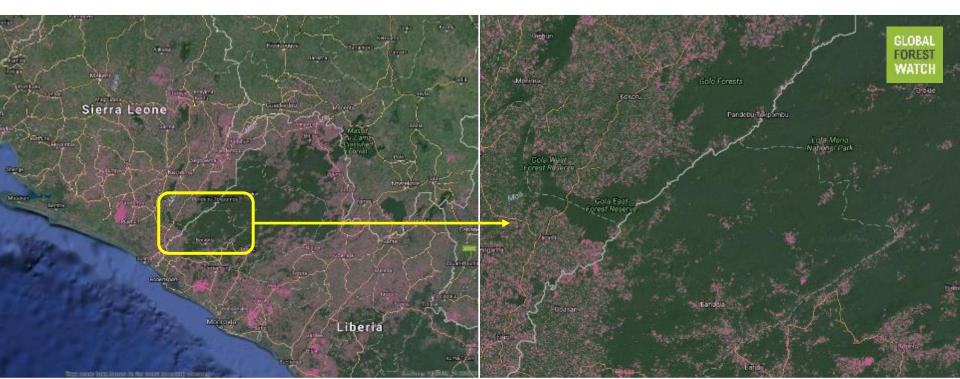
## Upper Guinean Forest Hotspot

- Historically ~120 million hectares → now reduced to patches of forest, separated by agriculture
- High biodiversity value, especially for primates
- Major threats: clearing for agriculture, extractive/mining operations, and bushmeat hunting



### The Gola Forest

- One of the last, large blocks of forest
- Includes largest intact forest in Sierra Leone
- Map: tree cover loss 2000-2014 in pink
- Forest edge is increasingly clear



### Gola's Remarkable Biodiversity

#### **Birds**



327 bird species; threatened birds include White Necked Picathartes, Rufous Fishing-Owl, Gola Malimbe.

#### **Fish**



31 species identified to date; more than 35% are only found within the region.

#### **Mammals**



9 species of threatened mammals, including Pygmy Hippopotamus, Western Chimpanzee, Jentink's Duiker, African Forest Elephant.



### Gola's Remarkable Biodiversity

#### **Butterflies**



Over 600 species; over 80% of all butterfly species known for Sierra Leone.

#### **Plants**



~2800 species of vascular plants; 650 are endemic.

#### **Amphibians**



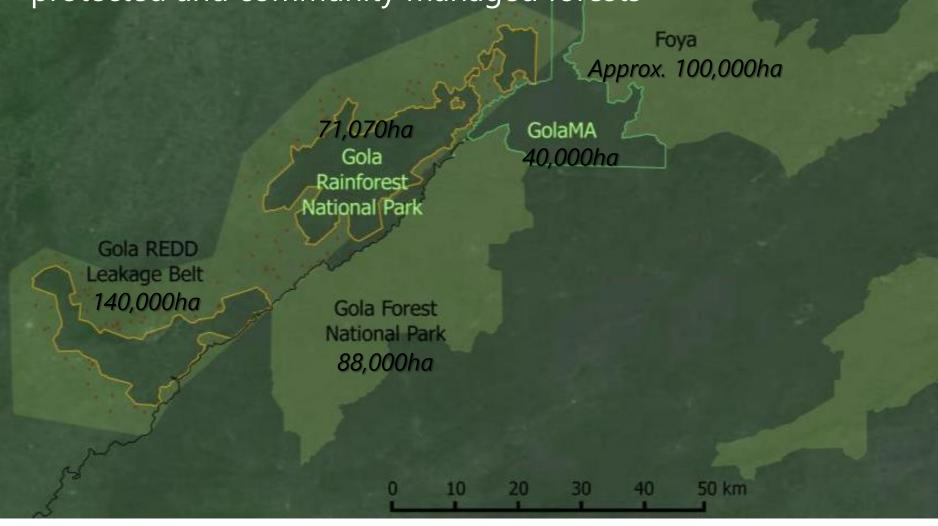
43 species, including critically endangered Tai toad; most restricted to Upper Guinea Forest.






## The Greater Gola Landscape

Vision: A transboundary mosaic covering 300,000 hectares of protected and community managed forests



### Our Approach

- Concurrent work in Sierra Leone and Liberia
- National BirdLife Partner leads
- BirdLife and its Partners provide technical and financial support
- Locally-tailored approaches with common themes
  - ✓ Forest protection
  - ✓ Community engagement
  - ✓ Education and development
  - ✓ Science and monitoring



# A Transboundary Partnership



## Progress to date...

- Surveys and scoping started in 1989
- Civil wars in 1990's delayed efforts

Gola REDD Leakage Belt REDD+ Project began in 2012, certified in 2015 Gola Rainforest National Park Declared in 2011

> Gola Forest National Park Declared in 2016

Foya

Proposed national park – surveys, planning and advocacy beginning

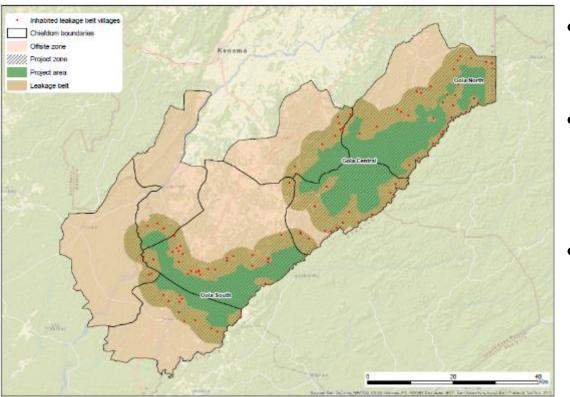
Community engagement underway

GolaMA

0 10 20 30 40 50 km

### Gola REDD+

- 1st public-private conservation partnership in Sierra Leone
- 1st REDD project for West Africa
- Protected area (green) + community managed "leakage belt" (brown)

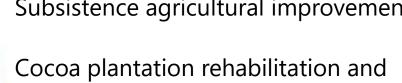


- 2015: VCS +CCB validated
- CCB double gold: biodiversity benefits + cc adaptation
- Expected to avoid over
   5 million tonnes CO2e
   emission in first 10yrs

### Sustainable Development

- 114 communities (~24,000 people) benefit in SL
- Livelihood projects and maintenance of forest ecosystem services

Subsistence agricultural improvement





improvement

Saving and lending scheme



Land use planning and co-management









## Science and Monitoring

To document, understand and monitor wildlife
To understand links to human activity (hunting, crop raiding)
To inform the management decisions of the project









# Looking to the future...

We are advancing an ambitious Greater Gola Landscape vision.

We believe in a multi-partner, multifaceted approach.

We are replicating success, learning from failures.

With 25 years already invested, we are committed to Gola, for people and for the planet. We are in it for the long haul!