

Cambodia Forest Reference Level

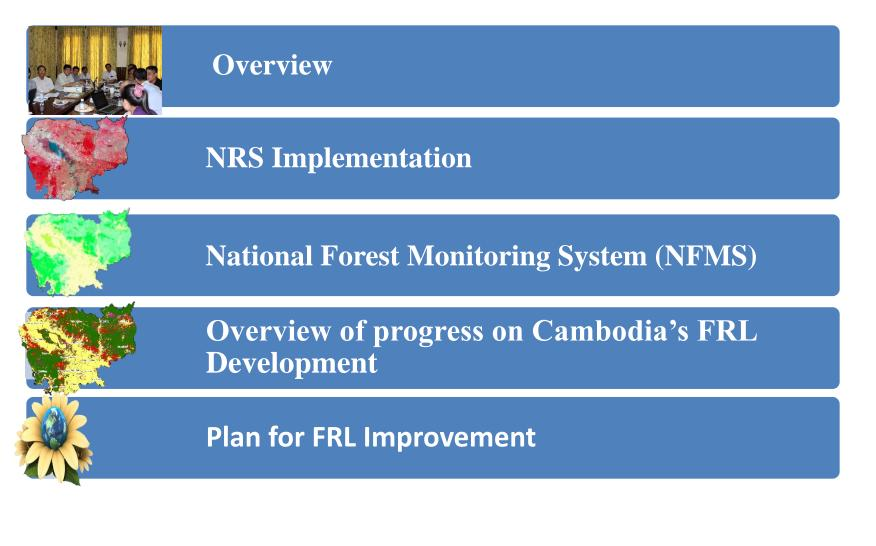
Enabling results-based payment for REDD+ in tropical forest : Lessons from reference setting

COP 22, 17 November 2016 Marrakech, Morocco

Mr. Chivin LENG , MRV/FRL Focal point



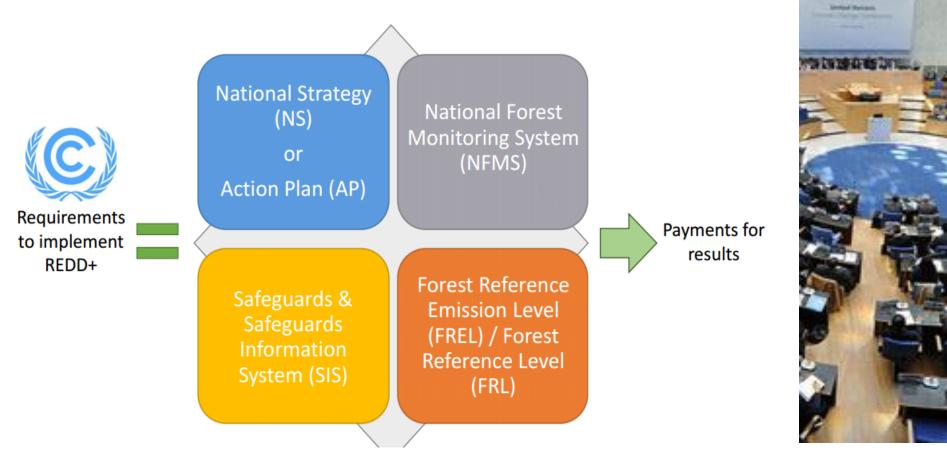
TABLE OF CONTENTS





Overview REDD+ AT CURRENT SITUATION

UNFCCCC/COP19- Warsaw Framework or REDD+ Rules



1. Phase in NRS Implementation

- First Phase 2017-2020 (Transection and NRS implementation): Detail REDD+ action and budget plan, develop NRS M&E, Revise NRS institutional coordination, and operation of the NFMS, FREL, SIS and starting NRS implementation.
- Second Phase 2021-2025 (Operation of the Resultbased finance):
 - Fully function of the NFMS, FREL, and SIS at the national level
 - Regular communicate with UNFCCC-(i.e NC, BURs, and other requirement)
 - Scale up more drivers to be addressed.

2 .National Forest Monitoring System (NFMS)

General Situation

Cambodia has already been implementing forest monitoring:

- Three key agencies responsible for forest monitoring, namely, Ministry of Environment (MoE), MAFF/Forestry Administration (FA) and Fishery Administration (FiA)
- LU/LC mapping interval is approximately four years (forest cover assessment program of MoE/FA/FiA.) by update two year (2016-2018)
- Mapping distribution of Evergreen, Semi-evergreen, Deciduous and other types.

Development Plan of SLMS (2016-2018)

(1) Improvements in current mapping technique, and preparation for next cycle of mapping is initiated.

(2) Exploration of technique to detect different carbon stock level, Exploration of <u>cost effective</u> methodology to detect forest degradation

- (3) Implementation of technique to assess accuracy of land use/cover change.
- (4) Further capacity building of young officials, both men and women, in satellite image interpretation and analysis will be conducted.

National Forest Inventory

- Scope: NFI design was completed and Large scale NFI trails are planned from 2017.
- FA, FiA and MoE are responsible for conducting inventory of forests under their respective jurisdiction.

CAMBODIA REDD+ NATIONAL PROGRAMME



Systematic sampling Uplands: 6 km x 6 km Wetlands: 4 km x 4 km 2-phase sampling, Man 1 st phase: 1 km x 1 km

2nd phase: 3 km x 3 km

3. Overview of progress on Cambodia's FRL Development

- ✤ Scale: National Level
 - Reasons:
 - Data availability (Nat. Level)
 - Forest estate under three institutions (FA, FiA, MoE)
 - Linkages to National policies to implement REDD+
- Scope of activity:
 - Target: Deforestation, Enhancement (afforestation)
 - Future Consideration: Forest Degradation (Wood fuels, etc.)

Target Carbon pools

above ground biomass

below ground biomass

Target GHG :

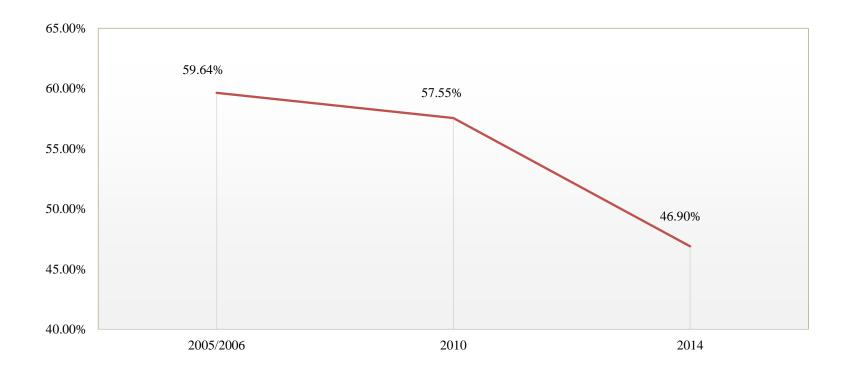
Only CO2

 Current up dated : RGC already announced on 01 November 2016 for submission of initial Forest Reference level for Cambodia under the UNFCCC



Historical Period to implement REDD+

Declining forest cover over historical reference period



Forest is refers to a unit of an ecosystem in the form of wetland and dry land covered by natural or planted vegetation with a height from 5m on an area of at least 0.5 hectares, and canopy crown cover of more than 10%. Excluding perennial crops, oil palm, rubber plantation.



4.Plan for FRL Improvement

- Improvements in both emission factors and activity data are expected through implementation of Cambodia's first NFI
- Accuracy assessment of change between map 2006-2014 (Area of Changed)
- Produce last update of LU/LC map 2016
- Development of country specific allometric equations is foreseen to improve biomass estimates
- It is foreseen to provided biennial updates of activity data
- Consistency between FRL submissions and National GHG reporting is strengthened by the establishment of a REDD+ database.
- FRL improve step after receiving technical comment from UNFCCC-TA



Phased Approach for FRL improvement

REDD+ DEVELOPMENT Phase II Phase I Phase III **Result-based** Positive incentives for Readiness demonstration verified performance activities NFMS DEVELOPMENT -National -Monitoring of Capacity monitoring of demonstration activities building & REDD+ -Additional development and -All elements development Capacity building for MRV for MRV in nlana FRL DEVELOPMENT Phase II Phase I Phase III Initial FRL TA BUR technical annex for Initial FRL FRL Improvements REDD+

Thank You!

Mr. Chivin LENG lengchivin@gmail.com

Website: www.cambodia-redd.org / http://www.un-redd.org



